



Bryan Park to Spring Park.

SIGNTYPE	5
KEY	

Mile marker

Trailhead Sign

Urban route Directional

Vehicular Directional

TRAIL KEY

Trail Access Point

Park

Existing Trail

Pedestrian Directional V Parking Sign

Regulatory Sign

Pedestrian Map

Warning

P Proposed

E Existing

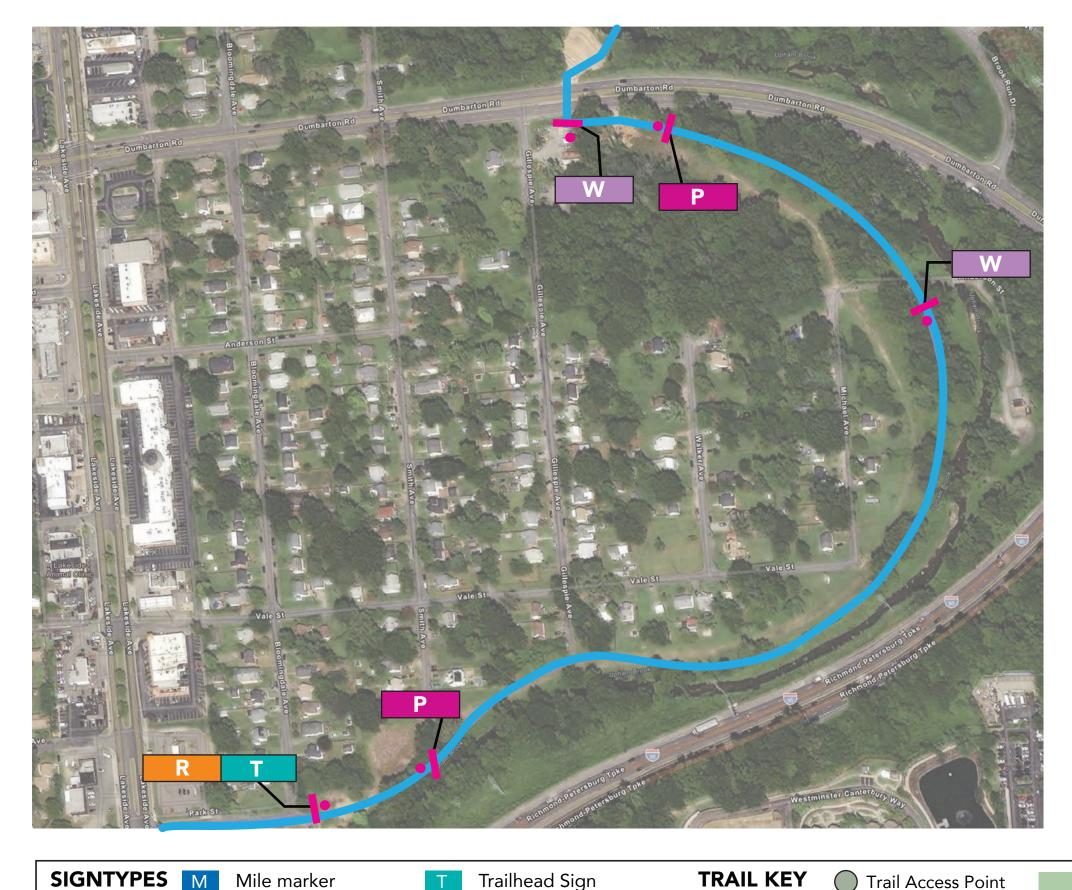
Proposed Trail

THIS DRAWING REPRESENTS DESIGN INTENT ONLY. Date

7.8.23 NTS

Client/Project
CVTA, Virginia
Wayfinding for Fall Line Trail

© 2023 AB Design, Inc.





Spring Park to Dumbarton Rd.

SIGNTYPES M **KEY**

Mile marker

Pedestrian Map

Trailhead Sign

Trail Access Point

Park

Urban route Directional Vehicular Directional

E Existing

Existing Trail

Pedestrian Directional V Parking Sign

Warning

P Proposed

Proposed Trail

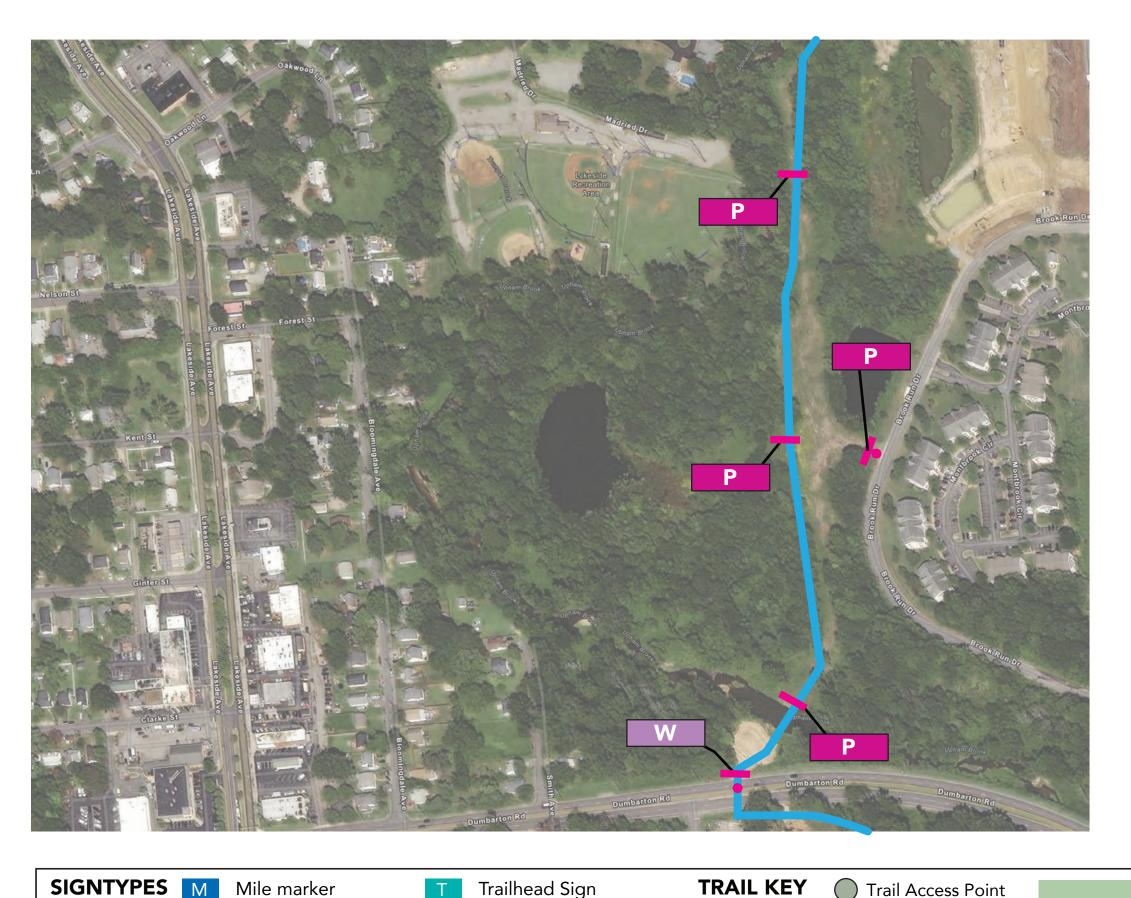
Bate 7.8.23 NTS

Client/Project
CVTA, Virginia
Wayfinding for Fall Line Trail

© 2023 AB Design, Inc.

Regulatory Sign

THIS DRAWING REPRESENTS DESIGN INTENT ONLY.





Dumbarton Rd. to Lakeside Recreation area.

SIGNTYPES M **KEY**

Mile marker

Trailhead Sign

Trail Access Point

Park

Existing Trail

Pedestrian Map Pedestrian Directional V

Vehicular Directional

Urban route Directional

Parking Sign Regulatory Sign Warning

P Proposed

E Existing

Proposed Trail

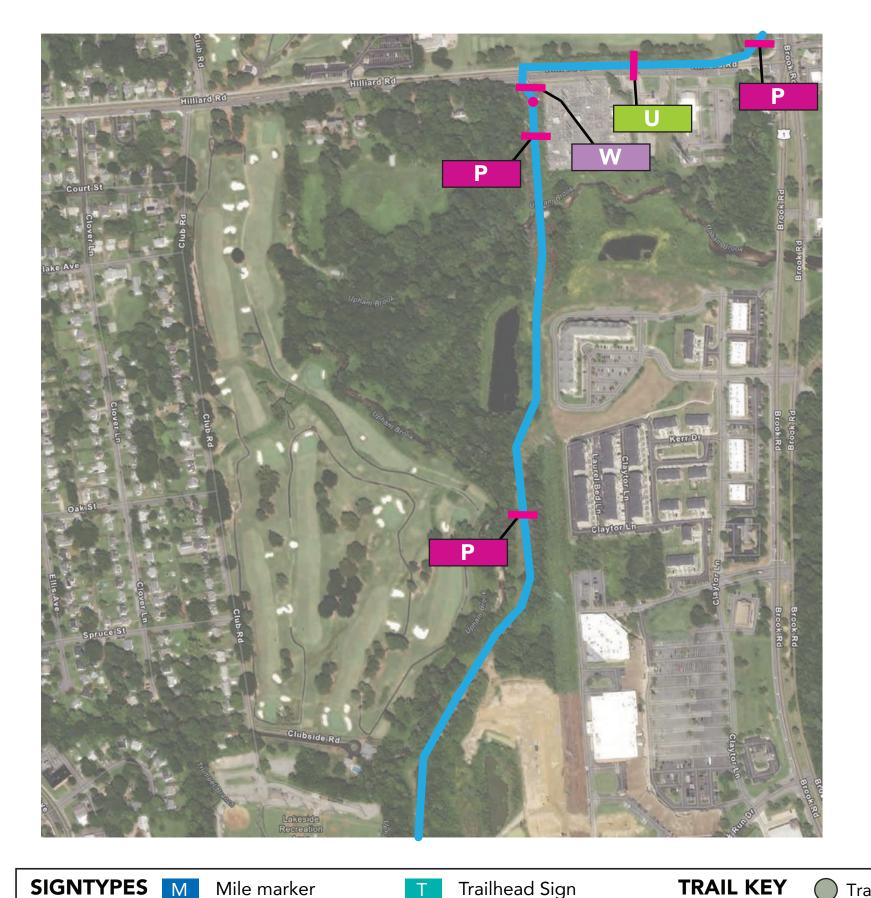
THIS DRAWING REPRESENTS DESIGN INTENT ONLY.

7.8.23 NTS

Client/Project
CVTA, Virginia
Wayfinding for Fall Line Trail

© 2023 AB Design, Inc.

Date





Lakeside Recreation area to Hilliard Rd.

SIGNTYPES M **KEY**

Mile marker

Trailhead Sign

Trail Access Point

E Existing

Park

Pedestrian Map

Existing Trail

Pedestrian Directional V

Vehicular Directional

Urban route Directional

P Proposed

Proposed Trail

Parking Sign Regulatory Sign

Warning

THIS DRAWING REPRESENTS DESIGN INTENT ONLY.

Date 7.8.23 NTS

Client/Project
CVTA, Virginia
Wayfinding for Fall Line Trail

© 2023 AB Design, Inc.